

An NSS Audio-Visual Library Presentation

John Guilday Cave Preserve

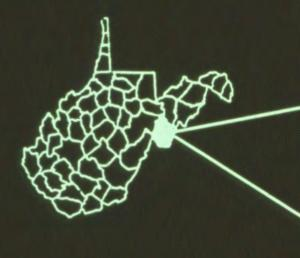
Guilday Cave Preserve Management Committee (1992)

S628

81 Slides

2/4/2021

The JOHN GUILDAY CAVE PRESERVE




PENDLETON COUNTY WEST VIRGINIA









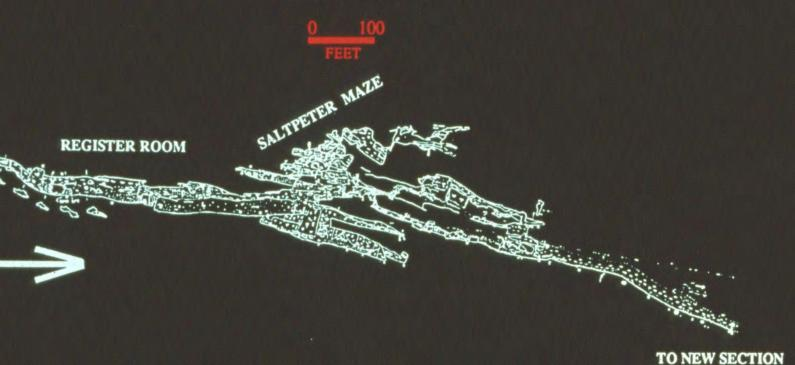



NEW TROUT CAVE

Pendleton County, West Virginia Elev. 1850 feet


NTRANCE

 N_{ORTH}



















































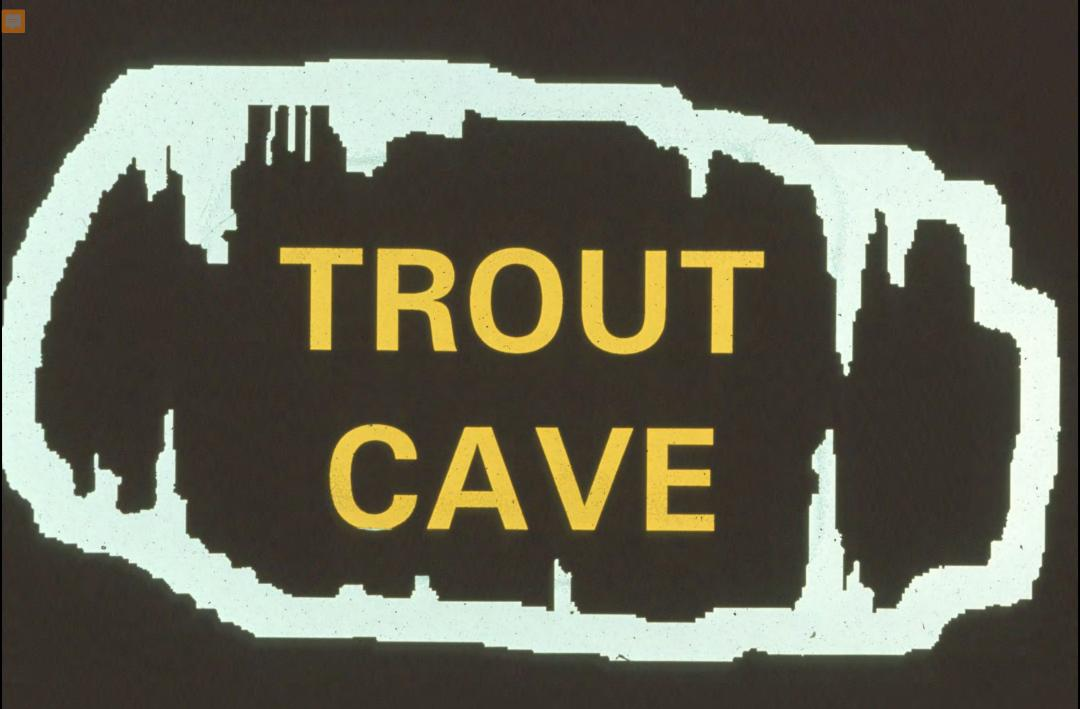




































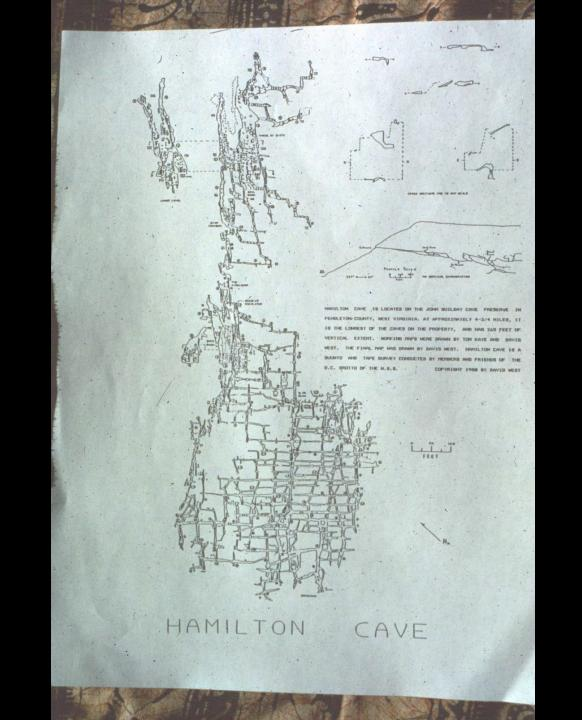

























10 CM




早


















































An NSS Audio-Visual Library Presentation

John Guilday Cave Preserve

By the Guilday Cave Preserver Management Committee (1992)

- Original slide program S628
- Slides digitized by David Caudle
- PowerPoint program created by David Socky
- 81 slides, with script in presenter notes
- PowerPoint created 2/4/2021



National Speleological Society 6001 Pulaski Pike Huntsville, AL 35810-1122 256- 852-1300 nss@caves.org https://caves.org/